



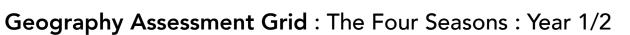
W	here do I live?							
G	roup: Year: Term:							
	Geography							
7	Do children know what a continent is?							
Lesson	Can children name and locate the seven continents?							
Le	Can children identify the UK on a world map?							
2 ر	Do children know that the United Kingdom is made up of different countries?							
Lesson	Can children name the countries and capital cities of the UK?							
Le	Can children identify the national flags of each of the countries of the UK?							
ر د	Can children name the four countries of the UK?							
Lesson	Can children name the capital cities of the UK?							
Le	Can children identify some features and characteristics of the UK?							
4	Do children know the difference be <mark>twe</mark> en a village, town and city?							
Lesson	Can children locate their local area on a map of the UK?							
Le	Can children use a variety of sources, including maps, to help them explore the local area?							
5	Do children know what addresses are used for?	- 1			- 8			
Lesson	Can children write their own address?							
Le	Can children describe where they live?							



## **Geography Assessment Grid**: Around the World: Year 1/2

Α	round the World							
G	roup: Year: Term:	-						
	Geography							
7	Do children know that the world is split into seven continents?							
Lesson	Can children locate Europe on a world map?							
Fe	Can children describe some of the geographical features and characteristics of France?							
2	Can children locate Asia on a world map?							
Lesson	Can children identify China on a world map?							
<b>F</b> e	Can children identify and describe some of the features and characteristics of China?							
33	Can children locate Australia on a world map?							
Lesson	Do children know that Australia is a country and a continent?							
Les	Can children identify and describe some of the features and characteristics of Australia?							
4	Can children locate Africa on a world map?							
Lesson	Can children identify Kenya on a world map?							
Les	Can children identify and describe some of the features and characteristics of Kenya?							
5	Can children locate North America on a world map?							
Lesson	Can children locate the United Stat <mark>es o</mark> f America o <mark>n a</mark> world map?							
Les	Can children identify and describe some of the features and characteristics of the USA?							
9 1	Can children locate South America on a world map?							
Lesson	Can children locate Brazil on a world map?							
Les	Can children identify and describe some of the features and characteristics of Brazil?	4						
7	Can children locate Antarctica on a world map?							
Lesson	Can children identify some of the characteristics and features of Antarctica?							
Les	Can children locate the seven continents of the world on a map and identify a country in each one?							

Copyright @ PlanBee Resources Ltd 2022 planbee.com





Τŀ	ne Four Sea	isons									
G	roup:	Year:		Term:							
		Geograp	hy								
-	Do children know that	weather patterns cha	inge through	out the year?							
Lesson	Do children know that	there are four season	ıs in a year?								
Le	Can children name the	months of each seas	on?								
2	Do children know whe	n spring is?									
Lesson	Can children describe	what the weather is li	?								
Le	Do children know that	spring is a time of ne	ints and animals?								
m	Do children know whe										
Lesson	Can children describe	er?									
Le	Can children identify a	for the summer?									
4	Do children know whe										
Lesson	Can children describe	what the weather in a	autumn is like	∍?							
Le	Can children use appro	opriate vo <mark>cab</mark> ulary to	de <mark>scr</mark> ibe aut	tumn?							
5 ر	Do children know whe	n winter is?									
sson	Can children describe	what the <mark>weat</mark> her is li	ke in winter?	2							
řě	Do children understan	d how weather can af	fect human a	activities?							
9 1	Can children name the						<u>a</u> 3				
Lesson	Can children identify the weather?	he different character	istics of each	n season in terms of		11.47					
	Can children express t	heir knowledge of sea	asons in a var	riety of ways?							





Д	t the Farm							
G	roup: Year: Term:							
	Geography							
<u>_</u>	Do children know what a farm is?							
Lesson	Do children understand that different types of farms are used for different purposes?							
Le	Can children explain why farms are important?							
2	Do children know that farms are in rural as opposed to urban areas?							
Lesson	Can children identify some of the features of farms?							
Le	Can children match the features of a farm to their functions?							
က	Do children know the four compass points?							
Lesson	Can children use compass points and appropriate locational language to navigate around a map?							
ٽ	Can children use symbols in a map?							
4	Do children know what the four sea <mark>sons</mark> of the yea <mark>r are</mark> ?							
Lesson	Can children describe what happens on a farm during each of the seasons?							
Le	Can children identify differences in weather patterns throughout the year?							
ιΩ	Can children describe differences between urban and rural areas?				3			
Lesson	Can children identify geographical features typical to towns and farms?							
Le	Can children identify ways in which towns and farms are different?							

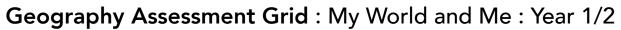




## **Geography Assessment Grid**: Let's go on Safari: Year 1/2

Le	et's go on Safari								
G	roup: Year: Term:								
	Geography								
<u>د</u>	Can children identify the seven continents and five oceans of the world?								
Lesson	Can children identify the continent of Africa on a world map?								
ت	Can children identify the country of Kenya on a world map?								
on 2	Do children know that countries near the equator are hotter than those nearer the North and South Poles?								
Lesson	Can children describe what the climate in Kenya is like?								
ت	Can children describe some of the differences between the climate in Kenya and the UK?								
6	Can children identify some animals that live in Kenya?								
Lesson	Can children use directional language to describe where things are on a map?								
Ë	Can children use the four compass points to describe where things are on a map?								
4	Do children know what the four points of a compass are?								
Lesson	Can children describe how to get from one place to another using compass points?								
Les	Can children locate features on a map using compass points?								
5	Can children use appropriate vocabulary to describe the physical geography of Kenya?								
Lesson	Can children identify features such as mountains, valleys, volcanoes, fields, towns, villages and cities?								
Les	Can children <mark>use adj</mark> ectives to describe <mark>vario</mark> us features?								
9 (	Do children know that there are different lifestyles and cultures within Kenya?								
Lesson	Can children describe the lifestyle and culture of some Kenyan people?								
Le	Can children identify similarities and differences between life in the Maasai tribe and life in the UK?				É	3			
7	Can children identify differences between Kenya and the UK?								
sson	Can children identify similarities between Kenya and the UK?		Y						
Fè	Can children identify ways in which their life is similar to and different from the life of a Kenyan child?								

Copyright @ PlanBee Resources Ltd 2022





y vvolia a	nd Me													
roup:	Year:	Term:												
	Geograph	у												
Can the children identify	the seven continents and	the five oceans?												
Can the children locate th	ne UK on a world map?													
Can the children say whe	re they would find hot co	unties and cold countries on a map?												
Can the children identify	the seven continents and	the five oceans?												
Can the children locate th	ne UK on a world map?													
Can the children name a	variety of land features?													
Can the children locate th	ne UK and Ecuador on a v	vorld map?												
Can the children say how	Quito and London are si	milar?												
Can the children say how	Quito and London are d	fferent?												
Can the children locate th	ne UK, poles and equator	on a world map?												
Can the children say whic	th animals they would exp	pect to find in a hot climate?												
Can the children say whic	th animals they would exp	pect to find in a cold climate?												
Can the children name ar photos?	nd recognis <mark>e s</mark> ome geogr	aphical physical features in the aerial												
Can the children name ar photos?	nd recogni <mark>se so</mark> me geogr	aphical human features in the aerial												
Can the children recognis	se landmarks in aerial pho	otos?												
Can the children draw the	eir own maps?													
Can the children use a ma	ap key?													
Can the children navigate	e around a map?	meworzka, provincija se pr												
	Can the children identify Can the children locate the Can the children say whee Can the children identify Can the children locate the Can the children locate the Can the children locate the Can the children say howe Can the children say howe Can the children say whice Can the children name are photos? Can the children recognist Can the children draw the Can the children draw the Can the children use a management of the children whice Can the children draw the Can the children use a management of the children	Can the children identify the seven continents and Can the children locate the UK on a world map? Can the children say where they would find hot co Can the children identify the seven continents and Can the children locate the UK on a world map? Can the children name a variety of land features? Can the children locate the UK and Ecuador on a variety can the children say how Quito and London are singled to the children say how Quito and London are displayed to the children say which animals they would expect the children say which animals they would expect the children name and recognise some geographotos? Can the children name and recognise some geographotos?	Geography  Can the children identify the seven continents and the five oceans?  Can the children locate the UK on a world map?  Can the children say where they would find hot counties and cold countries on a map?  Can the children identify the seven continents and the five oceans?  Can the children locate the UK on a world map?  Can the children name a variety of land features?  Can the children locate the UK and Ecuador on a world map?  Can the children say how Quito and London are similar?  Can the children say how Quito and London are different?  Can the children locate the UK, poles and equator on a world map?  Can the children say which animals they would expect to find in a hot climate?  Can the children say which animals they would expect to find in a cold climate?  Can the children name and recognise some geographical physical features in the aerial photos?  Can the children name and recognise some geographical human features in the aerial photos?  Can the children recognise landmarks in aerial photos?  Can the children draw their own maps?  Can the children use a map key?	Can the children identify the seven continents and the five oceans?  Can the children locate the UK on a world map?  Can the children say where they would find hot counties and cold countries on a map?  Can the children identify the seven continents and the five oceans?  Can the children locate the UK on a world map?  Can the children name a variety of land features?  Can the children locate the UK and Ecuador on a world map?  Can the children say how Quito and London are similar?  Can the children say how Quito and London are different?  Can the children locate the UK, poles and equator on a world map?  Can the children say which animals they would expect to find in a hot climate?  Can the children say which animals they would expect to find in a cold climate?  Can the children name and recognise some geographical physical features in the aerial photos?  Can the children name and recognise some geographical human features in the aerial photos?  Can the children recognise landmarks in aerial photos?  Can the children draw their own maps?  Can the children use a map key?	Can the children identify the seven continents and the five oceans?  Can the children locate the UK on a world map?  Can the children say where they would find hot counties and cold countries on a map?  Can the children identify the seven continents and the five oceans?  Can the children locate the UK on a world map?  Can the children locate the UK on a world map?  Can the children locate the UK and Ecuador on a world map?  Can the children say how Quito and London are similar?  Can the children say how Quito and London are different?  Can the children say how Quito and London are different?  Can the children say which animals they would expect to find in a hot climate?  Can the children say which animals they would expect to find in a cold climate?  Can the children name and recognise some geographical physical features in the aerial photos?  Can the children name and recognise some geographical human features in the aerial photos?  Can the children recognise landmarks in aerial photos?  Can the children draw their own maps?  Can the children use a map key?	Geography  Can the children identify the seven continents and the five oceans?  Can the children locate the UK on a world map?  Can the children say where they would find hot counties and cold countries on a map?  Can the children identify the seven continents and the five oceans?  Can the children locate the UK on a world map?  Can the children locate the UK on a world map?  Can the children locate the UK and Ecuador on a world map?  Can the children say how Quito and London are similar?  Can the children say how Quito and London are different?  Can the children locate the UK, poles and equator on a world map?  Can the children say which animals they would expect to find in a hot climate?  Can the children say which animals they would expect to find in a cold climate?  Can the children name and recognise some geographical physical features in the aerial photos?  Can the children recognise landmarks in aerial photos?  Can the children draw their own maps?  Can the children draw their own maps?	Geography  Can the children identify the seven continents and the five oceans?  Can the children locate the UK on a world map?  Can the children say where they would find hot counties and cold countries on a map?  Can the children identify the seven continents and the five oceans?  Can the children locate the UK on a world map?  Can the children locate the UK on a world map?  Can the children locate the UK and Ecuador on a world map?  Can the children locate the UK and Ecuador on a world map?  Can the children say how Quito and London are similar?  Can the children say how Quito and London are different?  Can the children locate the UK, poles and equator on a world map?  Can the children say which animals they would expect to find in a hot climate?  Can the children say which animals they would expect to find in a cold climate?  Can the children name and recognise some geographical physical features in the aerial photos?  Can the children name and recognise some geographical human features in the aerial photos?  Can the children recognise landmarks in aerial photos?  Can the children draw their own maps?  Can the children draw their own maps?  Can the children use a map key?	Geography  Can the children identify the seven continents and the five oceans?  Can the children locate the UK on a world map?  Can the children say where they would find hot counties and cold countries on a map?  Can the children identify the seven continents and the five oceans?  Can the children locate the UK on a world map?  Can the children name a variety of land features?  Can the children locate the UK and Ecuador on a world map?  Can the children say how Quito and London are similar?  Can the children say how Quito and London are different?  Can the children locate the UK, poles and equator on a world map?  Can the children say which animals they would expect to find in a hot climate?  Can the children say which animals they would expect to find in a cold climate?  Can the children name and recognise some geographical physical features in the aerial photos?  Can the children name and recognise some geographical human features in the aerial photos?  Can the children recognise landmarks in aerial photos?  Can the children draw their own maps?  Can the children draw their own maps?  Can the children draw their own maps?	Geography  Can the children identify the seven continents and the five oceans?  Can the children locate the UK on a world map?  Can the children say where they would find hot counties and cold countries on a map?  Can the children identify the seven continents and the five oceans?  Can the children locate the UK on a world map?  Can the children name a variety of land features?  Can the children locate the UK and Ecuador on a world map?  Can the children say how Quito and London are similar?  Can the children say how Quito and London are different?  Can the children say which animals they would expect to find in a hot climate?  Can the children say which animals they would expect to find in a cold climate?  Can the children name and recognise some geographical physical features in the aerial photos?  Can the children name and recognise some geographical human features in the aerial photos?  Can the children draw their own maps?  Can the children draw their own maps?  Can the children draw their own maps?  Can the children draw their own maps?	Geography  Can the children identify the seven continents and the five oceans?  Can the children locate the UK on a world map?  Can the children say where they would find hot counties and cold countries on a map?  Can the children identify the seven continents and the five oceans?  Can the children locate the UK on a world map?  Can the children name a variety of land features?  Can the children name a variety of land features?  Can the children locate the UK and Ecuador on a world map?  Can the children say how Quito and London are similar?  Can the children say how Quito and London are different?  Can the children locate the UK, poles and equator on a world map?  Can the children say which animals they would expect to find in a hot climate?  Can the children say which animals they would expect to find in a cold climate?  Can the children name and recognise some geographical physical features in the aerial photos?  Can the children name and recognise some geographical human features in the aerial photos?  Can the children recognise landmarks in aerial photos?  Can the children draw their own maps?  Can the children use a map key?	Geography  Can the children identify the seven continents and the five oceans?  Can the children locate the UK on a world map?  Can the children say where they would find hot counties and cold countries on a map?  Can the children identify the seven continents and the five oceans?  Can the children identify the seven continents and the five oceans?  Can the children locate the UK on a world map?  Can the children name a variety of land features?  Can the children say how Quito and Ecuador on a world map?  Can the children say how Quito and London are similar?  Can the children say how Quito and London are different?  Can the children say which animals they would expect to find in a hot climate?  Can the children say which animals they would expect to find in a local climate?  Can the children name and recognise some geographical physical features in the aerial photos?  Can the children name and recognise some geographical human features in the aerial photos?  Can the children recognise landmarks in aerial photos?  Can the children trace a map key?	Geography  Can the children identify the seven continents and the five oceans? Can the children locate the UK on a world map? Can the children say where they would find hot counties and cold countries on a map? Can the children say where they would find hot counties and cold countries on a map? Can the children locate the UK on a world map? Can the children locate the UK on a world map? Can the children locate the UK on a world map? Can the children locate the UK and Ecuador on a world map? Can the children say how Quito and London are similar? Can the children say how Quito and London are different? Can the children say how Quito and London are different? Can the children say which animals they would expect to find in a hot climate? Can the children say which animals they would expect to find in a cold climate? Can the children name and recognise some geographical physical features in the aerial photos? Can the children name and recognise some geographical human features in the aerial photos? Can the children recognise landmarks in aerial photos? Can the children faw their own maps? Can the children wheir own maps? Can the children wheir own maps? Can the children wheir own maps? Can the children say when a map key?	Geography  Can the children identify the seven continents and the five oceans? Can the children locate the UK on a world map? Can the children say where they would find hot counties and cold countries on a map? Can the children say where the UK on a world map? Can the children locate the UK on a world map? Can the children locate the UK on a world map? Can the children locate the UK on a world map? Can the children locate the UK and Ecuador on a world map? Can the children say how Quito and London are similar? Can the children say how Quito and London are different? Can the children say how Quito and London are different? Can the children say which animals they would expect to find in a hot climate? Can the children say which animals they would expect to find in a cold climate? Can the children name and recognise some geographical physical features in the aerial photos? Can the children recognise landmarks in aerial photos? Can the children wheir own maps? Can the children say amp key?	Geography  Can the children identify the seven continents and the five oceans? Can the children locate the UK on a world map? Can the children say where they would find hot counties and cold countries on a map? Can the children identify the seven continents and the five oceans? Can the children locate the UK on a world map? Can the children locate the UK on a world map? Can the children locate the UK on a world map? Can the children locate the UK on a world map? Can the children say how Quito and London are similar? Can the children say how Quito and London are different? Can the children say how Quito and London are different? Can the children say which animals they would expect to find in a hot climate? Can the children say which animals they would expect to find in a cold climate? Can the children name and recognise some geographical physical features in the aerial photos? Can the children name and recognise some geographical human features in the aerial photos? Can the children recognise landmarks in aerial photos? Can the children recognise landmarks in aerial photos? Can the children wheir own maps? Can the children wheir own maps? Can the children say a map key?  Can the children use a map key?

Copyright © PlanBee Resources Ltd 2022 planBee Resources Ltd 2022





C	ountries of the World							
G	roup: Year: Term:							
	Geography							
-	Do children know what a continent is?							
Lesson	Can children name each of the 7 continents?							
Le	Can children locate the 7 continents on a map?							
2	Can children locate the 7 continents on a map?							
Lesson	Can children use a map to locate different countries around the world?							
Ļ	Can children state which continent a particular country is in?							
m	Can children identify and name some of the highest mountains in different continents?							
uo;	Can children identify and name some of the longest rivers in different continents?							
Lesson	Can children use a variety of sources to find out about key geographical features of the 7 continents?	上						
4	Do children know what a capital city is?							
	Can children use maps to locate capital cities?							
Lesson	Can children use a variety of sources to find out about geographical features of a particula capital city?	r						
5 ر	Do children understand the difference between human and physical geography?							
Lesson 5	Can children use appropriate sources of information to find out about a particular country							
Ë	Can children locate countries, continents and cities on a map?				Á			
9 u	Can children identify similarities between different countries?							
Lesson	Can children identify differences between countries?							
, e	Do children understand that all countries have different features and characteristics?							



Geography Assessment Grid: Where does our food come from?: Year 3/4

W	here does our food come from?
G	roup: Year: Term:
	Geography
n 1	Do children know that the United Kingdom is in the Northern Hemisphere?
Lesson	Do children understand that our food comes from different places around the world?
	Can children explain some of the ways in which food is processed and transported around the world?
n 2	Can children describe some of the conditions in temperate climate zones?
sson	Do children know some of the foods that are produced in temperate climate zones?
<u>F</u>	Can children explain how these foods are transported long distances?
n 3	Do children know where the tropics are?
Lesson	Can children describe the conditions of tropical climate zones?
Le	Can children explain how buying fair trade produce benefits food growers?
n 4	Do children know what a biome is?
Lesson	Can children explain how land is changed to enable more food to be produced?
Le	Do children understand some of the consequences of changing the way land is used?
5 ר	Do children know where in the world mediterranean climate zones are found?
sson	Can children describe the conditions in mediterranean climate zones?
Le.	Can children describe some ways in whi <mark>ch la</mark> nd is used fo <mark>r far</mark> ming in mediterranean climate zones?
9	Do children <mark>know wh</mark> at longitude and la <mark>titud</mark> e lines are?
on	Can children describe the climate in the United Kingdom and other temperate climate zones?
Lesson	Can children explain some ways in which land is used by farmers to produce food in the United Kingdom?
n 7	Can children use hemisphere, longitude and latitude to describe locations?
Lesson	Can children describe some differences between climate zones?
le L	Do children know that some food sold in the United Kingdom comes from other parts of the world?

Copyright © PlanBee Resources Ltd 2022 planBee Resources Ltd 2022





In	the Desert						
G	Year: Term:						
	Geography						
_	Do children know what a desert is?						
Lesson	Can children locate some of the world's major deserts on a world map?						
<b>L</b> e	Do children know that not all deserts are hot and sandy?						
2 ر	Do children know that deserts are characterised by extremely low rainfall?						
Lesson	Can children describe the weather and climate of deserts around the world?						
Le	Can children analyse data to find out about desert climates?						
3	Do children know that deserts change over time?						
Lesson	Do children know how sand dunes are formed?						
Le	Can children describe the process of erosion to create various rock formations?						
4	Do children know that much of the desert is too hostile to be lived in by humans?						
Lesson	Can children name some of the ways in which deserts are used by humans?						
Le	Can children list some of the natural resources of the desert, such as oil?						
5	Do children know that many people live in deserts?						
Lesson	Can children describe some of the challenges faced by desert dwellers?						
Le	Do children know how cities grow and survive in deserts?			_			
9 ر	Can children describe what desertification is?						
Lesson 6	Do children know why desertification is happening?						
Le	Can children describe the effects of desertification?						



# Geography Assessment Grid: Our European Neighbours: Year 3/4

				, -	_	Ī					
0	ur European	n Neighbo	urs								
G	roup:	Year:		Term:							
		Geograph	ıy								
_	Can children locate Europe	e on a world map?									
Lesson	Do children know that the	UK is a country in Europ	pe?								
Les	Can children describe som	e of the geographical fo	eatures of Eu	urope?							
7	Can children locate Europe										
Lesson	Can children identify Europ										
Le	Can children use a map to										
m	Can children match Europe		$\top$								
Lesson	Do children know that ther	pe, including the euro?									
Ľe	Can children describe ways										
4	Can children describe what	t a capital city is?									
Lesson	Can children identify the ca	apital cities of some Eur	ropean count	ntries?							
Le	Can children locate Europe	ean capita <mark>l ci</mark> ties on a m	na <mark>p?</mark>								
D.	Can childre <mark>n identif</mark> y landn	narks bel <mark>ongi</mark> ng to diffe	er <mark>ent Euro</mark> pe:	ean cities?	Т						
Lesson	Can children use a variety o	of source <mark>s to find out al</mark>	bout the geo	ographical features of cities?							
Fe	Can children compare and	contrast two different E	European citi	ies?				-			
9 ر	Do children understand the	e difference between hu	uman and ph	nysical geography?							
Lesson	Can children use a variety o	of sources of informatio	on to find out	t about a particular country?							
Le	Can children present the in	nformation they have fo	ound out app	propriately?							

Copyright @ PlanBee Resources Ltd 2022





S	ettlements								
G	roup:	Year:	Term:						
		Geography							
<u>-</u>	Can children explain who so	hey settled in Britain?							
Lesson	Can children describe the n	needs of early settlers and how the	ey chose land to suit these needs?						
Ë	Do children know the origir	ns of some common British place	names?						
7	Can children define hamlet:	ts, villages, towns and cities?							
Lesson		ner a settlement is a hamlet, villag	•						
Les	Can children explain how so this is?	ome settlements have changed o	ver time, giving reasons as to why						
ع	Do children know that there	e are lots of different types of mar	os, including Ordnance Survey maps?						
Lesson	Can children identify a varie	ety of map symbols and abbreviat	ions correctly?						
a	Can children use an Ordnar	ons about a settlement?							
4	Can children locate a squar	s?							
Lesson	Can children locate a squar	re using six-figure grid references?	?						
Fe	Can children create their ov	wn question <mark>s in</mark> volving grid <mark>refe</mark> re	nces?						
Ω.	Can children describe why	a plot of la <mark>nd w</mark> ould be go <mark>od fo</mark> r	a new settlement?						
Lesson	Can children make decision settlement?	rices they will include in a new							
P.	Can children make decision	ns about how they will set out thei	r settlement?			2			
9 (	Can children follow a plan t	to create a map?							
Lesson 6	Can children create a key fo	or a map?							
ř.	Can children evaluate their	finished settlement maps and dis	cuss what works well?						





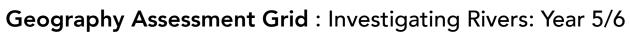
	<u> </u>									
E	arning a Livi	ng								
G	roup:	Year:	Term:							
		Geography								
-	Can children explain some	e of the reasons why people work	k?							
Lesson	Can children identify a var	riety of different jobs and their rol	oles?							
Les	Can children describe whi	t like to do?								
7	Can children identify the n	main job sectors?								
Lesson	Can children match a varie	ety of jobs to their sectors?								
Le	Do children know that not	all jobs are paid equally?								
က	Do children know what the	e economy is?								
Lesson	Can children name some o	of the main industries in the UK?	)							
Ļ	Can children identify areas	s on the UK on a map?								
4	Do children know that diffe	erent parts of the world have diffe	ferent industries?							
Lesson	Can children describe som	ne of the ways in which people in	n other countries earn a living?							
Fe	Do children know that a lo	ot of jobs i <mark>nvo</mark> lve the man <mark>ufac</mark> ture	re and trade of items?							
35	Do children know some of	f the reaso <mark>ns w</mark> hy some a <mark>dults</mark> are	e unemployed?							
Lesson	Can children describe som	ne of the e <mark>ffect</mark> s unemplo <mark>yment h</mark>	has on people?							
Le	Do children know that the	government supports unemploy	yed people financially?							
9 uc	Do children know that som families?	ne children in poorer countries ha	nave to work to support their							
Lesson	Do children understand th	ne link between education and en	mployment?				111			
ٽ	Can children express their	own ideas about the sort of job	they would like in the future?							



## **Geography Assessment Grid**: The United Kingdom: Year 5/6

	<u> </u>		_			-		
TI	ne United Kingdom							
G	roup: Year: Term:							
	Geography							
<u>-</u>	Can children locate the United Kingdom on a world map?							
Lesson	Can children name and locate the countries and capital cities of the United Kingdom?							
Ľě	Do children know some facts about the human geography of the United Kingdom, such as population and life expectancy?							
n 2	Do children know what a county is?							
Lesson	Can children identify the counties of the UK?							
್ತಿ	Can children place counties of the UK on a map?							
در	Can children describe what a city is?							
Lesson	Can children identify cities of the UK?							
Le Le	Can children locate UK cities on a map?							
4	Do children know how mountains and hills are formed?							
Lesson	Can children identify major hill and mountain ranges of the UK?							
Les	Can children use a variety of sources to find out about hills and mountains, and communicate their findings appropri <mark>ate</mark> ly?							
ιO	Can children identify the oceans and seas that surround the UK?							
Lesson	Do children know that the UK has a varied coastline?							
Le	Can children use and understand vocabulary relating to seas and coasts?			4				
9 ر	Can children understand and describe the journey of a river from source to sea?							
Lesson	Can children name some of the major rivers of the UK?							
Le	Can children find out and analyse information about rivers of the UK?							

Copyright @ PlanBee Resources Ltd 2022 planbee.com





In	vestigating	Rivers								
G	Group: Year: Term:									
	Geography									
-	Do children understand v	why the water cycle is an	important process on our planet?							
Lesson	Do children understand t	he steps involved in the	water cycle?							
Le	Can children explain the	water cycle in their own	words?							
2	Can children explain wha	ıt a river is?								
Lesson	Do children know some o	of the features of a river?								
Le	Can children explain the	nsportation and deposition?								
33	Can children describe so	me river uses?								
Lesson	Can children use second	formation?								
Le	Can children support the	nd specific data?								
4	Do children understand s	some of the causes of wa	ter pollution?							
Lesson	Do children understand t	he effect water pollution	has on the environment?							
Le	Are children able to think	c about wat <mark>er</mark> pollution c	n local and global scales?							
5 -	Can children ask geograp	ohical ques <mark>tions</mark> ?								
Lesson 5	Can children use second	ary sources <mark>of informatic</mark>	n to find out answers to specific questions?							
a	Can children use the inte	rnet to help them with a	geographical enquiry?		9		- 1			
9 (	Can children choose a lir	ne of enquiry for an inves	tigation?							
Lesson 6	Can children use second	ary sources to find answ	ers to geographical questions?							
Le	Can children choose a su	itable way to present th	ir findings?							





South America									
Group: Year: Term:									
	Geography								
7	Can children locate the continent of South America on a world map?								
Lesson	Can children name the countries of South America?								
Ë	Can children identify the countries of South America on a map?								
1 2	Do children know that different parts of the world have different climates?								
Lesson	Can children name and locate some of the different climates in South America?								
Les	Can children describe some of the different climates in South America?								
3	Do children know that the Andes run the length of South America?								
Lesson	Do children know how the Andes were formed?								
Fe	Do children know some of the ways in which the Andes are used?								
4 ر	Can children describe the difference between human and physical geography?								
Lesson	Can children describe some aspects of the human geography of South America?								
Fé	Can children present their findings in a variety of ways?								
5 (	Do children know what world trade is?								
Lesson	Can children name some of the biggest expo <mark>rts of</mark> South America?								
Fe	Can children identify some of the main industries in various South American countries?								
6 ر	Can children use a variety of sources of information to find out about a specific South American country?								
Lesson	Can children select appropriate facts, figures and images to include in their work?								
Fe	Can children present geographical information in a variety of ways?	- 1				3			
7 ر	Can children name a key difference or similarity between the UK and a region of South America's human geography?								
Lesson	Can children name a key difference or similarity between the UK and a region of South America's physical geography?								
Les	Can children provide a feasible explanation of one of these similarities or differences?								

## **Cross-curricular Assessment Grid : Extreme Earth**



					_	_						
		7	Know that places in the world near the equator are generally hot.									
	ı	Lesson	Do children know that the coldest places in the world are by the poles?									
	Ŀ	ٽ	Can children describe how climate and weather varies around the world?									
		2 ر	Know that all the water in the world moves in a continuous cycle.									
	ı	Lesson	Can children describe the different stages of the water cycle?									
	L	ت	Can children describe what a drought is and how they are caused?									
		3 ر	Can children identify and name examples of extreme weather?									
>		Lesson	Explain why some of these examples of extreme weather occur.									
ヘロロマロンしょう	ξ .	ٽ	Communicate their knowledge of extreme weather in a variety of ways.									
֡֞֓֓֓֓֓֓֓֓֓֓֓֓֓֓֓֓֓֓֓֓֓֓֓֓֓֡֓֓֡֓֓֡֓֓֓֡֓	5	4	Do children know what causes earthquakes?									
טבי	5	esson	Know that some places in the world are more prone to earthquakes than others?									
	L	_	Can children use maps to identify areas that are prone to earthquakes?									
		5	Know that a tsunami is caused by movement of tectonic plates.									
		Lesson	Can children describe the effects of a tsunami?									
	1	۳	Can children identify areas of high risk on a world map?									
		9	Do children know why volcanoes erupt?	<u> </u>				8	B			
		Lesson	Can children convey their knowledge of volcanoes in a variety of ways?									
		Le	Describe volcanoes using geographical and descriptive language.									





ur Local Are	ea												
Group: Year: Term:													
Geography													
Can children explain the c	lifferences between human ar	nd physical geography?											
Can children give example	es of economic activities?												
Do children understand th	e differences between impor	ts and exports?											
Can children explain the c	lifferences between human ar	nd physical geography?											
Can children describe the	differences between comme	rcial, industrial and residential areas?											
Can children explain how	the land around their school	is used?											
Can children explain the c	lifferences between human ar	nd physical geography?											
Can children name differe													
Can children describe the	different services available in	their local area?											
Can children explain the c	lifferences between human ar	nd physical geography?											
Can children name the dif	ferent climate zones?												
Do children know which cl	imate they live in?												
Can children explain the c	lifference <mark>s bet</mark> ween huma <mark>n</mark> ar	nd physical geography?											
Can children explain the c	lifferences <mark>between rivers and</mark>	d streams?											
Can children explore map	s using grid references?						Į.						
Can children explain the c	lifferences between human ar	nd physical geography?											
Can children explain the c	lifferences between mountair	ns and hills?											
Can children name some (	upland areas in the UK?												
	Can children explain the common commo	Can children explain the differences between human as Can children give examples of economic activities?  Do children understand the differences between import Can children explain the differences between human as Can children describe the differences between comme Can children explain how the land around their school Can children explain the differences between human as Can children explain the differences between human as Can children describe the different services available in Can children explain the different climate zones?  Do children hame the different climate zones?  Do children explain the differences between human as Can children explain the differences between human as Can children explain the differences between rivers and Can children explain the differences between rivers and Can children explain the differences between human as C	Geography  Can children explain the differences between human and physical geography?  Can children give examples of economic activities?  Do children understand the differences between imports and exports?  Can children explain the differences between human and physical geography?  Can children describe the differences between commercial, industrial and residential areas?  Can children explain how the land around their school is used?  Can children explain the differences between human and physical geography?  Can children name different types of settlements?  Can children describe the different services available in their local area?  Can children explain the differences between human and physical geography?  Can children name the different climate zones?  Do children know which climate they live in?  Can children explain the differences between human and physical geography?  Can children explain the differences between rivers and streams?  Can children explain the differences between human and physical geography?  Can children explain the differences between human and physical geography?  Can children explain the differences between human and physical geography?  Can children explain the differences between human and physical geography?	Geography  Can children explain the differences between human and physical geography?  Can children give examples of economic activities?  Do children understand the differences between imports and exports?  Can children explain the differences between human and physical geography?  Can children explain the differences between commercial, industrial and residential areas?  Can children explain how the land around their school is used?  Can children explain the differences between human and physical geography?  Can children explain the differences between human and physical geography?  Can children name different types of settlements?  Can children explain the differences between human and physical geography?  Can children explain the differences between human and physical geography?  Can children explain the differences between human and physical geography?  Can children explain the differences between human and physical geography?  Can children explain the differences between human and physical geography?  Can children explain the differences between human and physical geography?  Can children explain the differences between human and physical geography?  Can children explain the differences between human and physical geography?  Can children explain the differences between human and physical geography?  Can children explain the differences between human and physical geography?	Geography  Can children explain the differences between human and physical geography?  Can children give examples of economic activities?  Do children understand the differences between imports and exports?  Can children explain the differences between human and physical geography?  Can children explain the differences between commercial, industrial and residential areas?  Can children explain how the land around their school is used?  Can children explain the differences between human and physical geography?  Can children ame different types of settlements?  Can children explain the differences between human and physical geography?  Can children explain the differences between human and physical geography?  Can children explain the differences between human and physical geography?  Can children know which climate they live in?  Can children explain the differences between human and physical geography?  Can children explain the differences between human and physical geography?  Can children explain the differences between human and physical geography?  Can children explain the differences between human and physical geography?  Can children explain the differences between human and physical geography?  Can children explain the differences between human and physical geography?  Can children explain the differences between human and physical geography?	Geography  Can children explain the differences between human and physical geography?  Can children give examples of economic activities?  Do children understand the differences between imports and exports?  Can children explain the differences between human and physical geography?  Can children explain the differences between commercial, industrial and residential areas?  Can children explain how the land around their school is used?  Can children explain the differences between human and physical geography?  Can children name different types of settlements?  Can children describe the differences between human and physical geography?  Can children explain the differences between human and physical geography?  Can children explain the differences between human and physical geography?  Can children know which climate they live in?  Can children explain the differences between human and physical geography?  Can children explain the differences between rivers and streams?  Can children explain the differences between rivers and streams?  Can children explain the differences between human and physical geography?  Can children explain the differences between human and physical geography?  Can children explain the differences between human and physical geography?  Can children explain the differences between human and physical geography?  Can children explain the differences between human and physical geography?	Geography  Can children explain the differences between human and physical geography?  Can children give examples of economic activities?  Do children understand the differences between imports and exports?  Can children explain the differences between human and physical geography?  Can children describe the differences between commercial, industrial and residential areas?  Can children explain how the land around their school is used?  Can children explain the differences between human and physical geography?  Can children explain the differences between human and physical geography?  Can children describe the different services available in their local area?  Can children explain the differences between human and physical geography?  Can children explain the differences between human and physical geography?  Can children know which climate they live in?  Can children explain the differences between human and physical geography?  Can children explain the differences between human and physical geography?  Can children explain the differences between human and physical geography?  Can children explain the differences between human and physical geography?  Can children explain the differences between human and physical geography?  Can children explain the differences between human and physical geography?  Can children explain the differences between human and physical geography?  Can children explain the differences between human and physical geography?	Geography  Can children explain the differences between human and physical geography?  Can children give examples of economic activities?  Do children understand the differences between imports and exports?  Can children explain the differences between human and physical geography?  Can children explain the differences between commercial, industrial and residential areas?  Can children explain how the land around their school is used?  Can children explain the differences between human and physical geography?  Can children explain the differences between human and physical geography?  Can children describe the different services available in their local area?  Can children describe the different services available in their local area?  Can children explain the differences between human and physical geography?  Can children name the different climate zones?  Do children know which climate they live in?  Can children explain the differences between human and physical geography?  Can children explain the differences between rivers and streams?  Can children explain the differences between human and physical geography?  Can children explain the differences between human and physical geography?  Can children explain the differences between human and physical geography?  Can children explain the differences between human and physical geography?  Can children explain the differences between human and physical geography?  Can children explain the differences between human and physical geography?	Geography  Can children explain the differences between human and physical geography?  Can children give examples of economic activities?  Do children understand the differences between imports and exports?  Can children explain the differences between human and physical geography?  Can children explain the differences between commercial, industrial and residential areas?  Can children explain how the land around their school is used?  Can children explain the differences between human and physical geography?  Can children explain the differences between human and physical geography?  Can children explain the different services available in their local area?  Can children explain the different explain the differences between human and physical geography?  Can children explain the different climate zones?  Do children know which climate they live in?  Can children explain the differences between human and physical geography?  Can children explain the differences between human and physical geography?  Can children explain the differences between human and physical geography?  Can children explain the differences between human and physical geography?  Can children explain the differences between human and physical geography?  Can children explain the differences between human and physical geography?  Can children explain the differences between human and physical geography?  Can children explain the differences between human and physical geography?  Can children explain the differences between human and physical geography?	Geography  Can children explain the differences between human and physical geography?  Can children give examples of economic activities?  Do children understand the differences between imports and exports?  Can children explain the differences between human and physical geography?  Can children explain the differences between commercial, industrial and residential areas?  Can children explain how the land around their school is used?  Can children explain how the land around their school is used?  Can children explain the differences between human and physical geography?  Can children explain the different types of settlements?  Can children describe the different services available in their local area?  Can children explain the differences between human and physical geography?  Can children explain the different climate zones?  Do children know which climate they live in?  Can children explain the differences between human and physical geography?  Can children explain the differences between human and physical geography?  Can children explain the differences between rivers and streams?  Can children explain the differences between rivers and streams?  Can children explain the differences between human and physical geography?  Can children explain the differences between human and physical geography?  Can children explain the differences between human and physical geography?  Can children explain the differences between human and physical geography?  Can children explain the differences between human and physical geography?	Geography  Can children explain the differences between human and physical geography?  Can children give examples of economic activities?  Do children understand the differences between imports and exports?  Can children explain the differences between human and physical geography?  Can children explain the differences between human and physical geography?  Can children explain how the land around their school is used?  Can children explain how the land around their school is used?  Can children explain the differences between human and physical geography?  Can children name different types of settlements?  Can children hame different services available in their local area?  Can children explain the differences between human and physical geography?  Can children explain the different climate zones?  Do children know which climate they live in?  Can children explain the differences between human and physical geography?  Can children explain the differences between human and physical geography?  Can children explain the differences between rivers and streams?  Can children explain the differences between human and physical geography?  Can children explain the differences between human and physical geography?  Can children explain the differences between human and physical geography?  Can children explain the differences between human and physical geography?  Can children explain the differences between human and physical geography?  Can children explain the differences between human and physical geography?  Can children explain the differences between human and physical geography?  Can children explain the differences between human and physical geography?  Can children explain the differences between human and physical geography?	Geography  Can children explain the differences between human and physical geography?  Can children give examples of economic activities?  Do children understand the differences between imports and exports?  Can children explain the differences between human and physical geography?  Can children explain the differences between human and physical geography?  Can children explain how the land around their school is used?  Can children explain how the land around their school is used?  Can children explain the differences between human and physical geography?  Can children name different types of settlements?  Can children explain the differences between human and physical geography?  Can children explain the different services available in their local area?  Can children explain the different climate zones?  Do children know which climate they live in?  Can children explain the differences between human and physical geography?  Can children explain the differences between human and physical geography?  Can children explain the differences between human and physical geography?  Can children explain the differences between human and physical geography?  Can children explain the differences between human and physical geography?  Can children explain the differences between human and physical geography?  Can children explain the differences between human and physical geography?  Can children explain the differences between human and physical geography?  Can children explain the differences between human and physical geography?  Can children explain the differences between human and physical geography?  Can children explain the differences between human and physical geography?  Can children explain the differences between human and physical geography?  Can children explain the differences between human and physical geography?	Geography  Can children explain the differences between human and physical geography?  Can children give examples of economic activities?  Do children understand the differences between imports and exports?  Can children explain the differences between human and physical geography?  Can children describe the differences between commercial, industrial and residential areas?  Can children explain how the land around their school is used?  Can children explain the differences between human and physical geography?  Can children explain the different services available in their local area?  Can children explain the different services available in their local area?  Can children explain the different climate zones?  Do children know which climate they live in?  Can children explain the differences between human and physical geography?  Can children explain the differences between human and physical geography?  Can children explain the differences between human and physical geography?  Can children explain the differences between rivers and streams?  Can children explain the differences between human and physical geography?  Can children explain the differences between human and physical geography?  Can children explain the differences between human and physical geography?  Can children explain the differences between human and physical geography?  Can children explain the differences between human and physical geography?  Can children explain the differences between human and physical geography?  Can children explain the differences between human and physical geography?  Can children explain the differences between human and physical geography?  Can children explain the differences between human and physical geography?







**Geography Assessment Grid**: North America: Year 5/6 **North America** Group: Year: Term: Geography Can children locate the continent of North America on a world map? Lesson Can children name the countries of North America? Can children locate North American countries on a map? Can children identify some different climate zones in North America? Lesson Can children investigate the climate of a particular area? Can children compare climates in North America? Do children know the difference between human and physical geographical features? Lesson Can children identify and describe some geographical features of North America? Can children describe how certain geographical features are formed? Do children know what a capital city is? Lesson Can children identify North American capital cities and match them to their countries? Can children explore features of different capital cities, such as language and population? Can children explain why different parts of the world have different time zones? Lesson Can children calculate the time at different locations in North America based on GMT? Can children calculate corresponding times within different locations in North America? Can children compare the physical geography of a region in the UK and a region in North America? Can children compare the human geography of a region in the UK and a region in North America? Can children use a variety of appropriate sources to find out about the human and physical geography of a region? Can children use a variety of sources of information to find out about a specific North American country? Lesson Can children select appropriate facts, figures and images to include in their work? Can children present geographical information in a variety of ways?

Copyright @ PlanBee Resources Ltd 2022 planbee.com